

V

22 FEB 2024

ō

21 MAR 2024

#### DEPARTURE ROUTE DESCRIPTION

TAKEOFF RUNWAY 13: Climb on heading 126° or as assigned by ATC for vectors to cross GARDS at or above 5000, thence. . . .

TAKEOFF RUNWAY 31: Climb on heading 306° or as assigned by ATC for vectors to cross GARDS at or above 5000, thence. . . .

 $\dots$  on track 224° to BNDIA. Maintain altitude assigned by ATC. Expect filed altitude 10 minutes after departure.

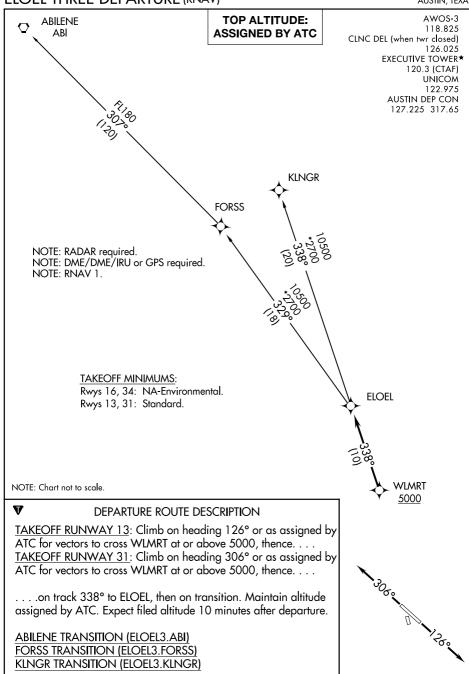
NOTE: Chart not to scale.

22 FEB 2024

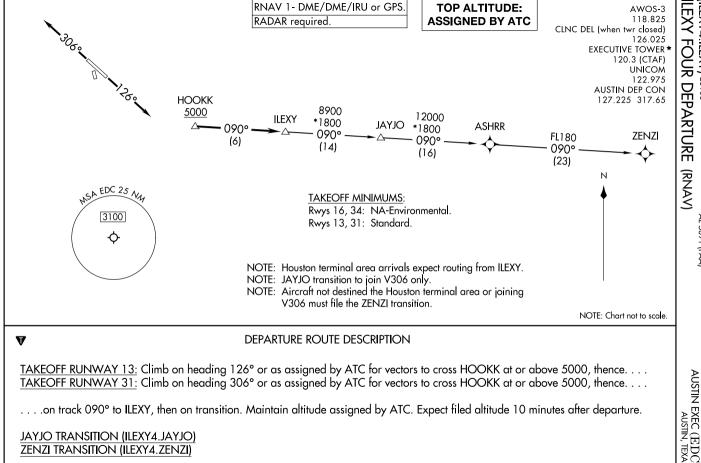
ō

21 MAR 2024

# ELOEL THREE DEPARTURE (RNAV)



# ELOEL THREE DEPARTURE (RNAV) (ELOEL3.ELOEL) 22APR21



TAKEOFF RUNWAY 31: Climb on heading 306° or as assigned by ATC for vectors to cross HOOKK at or above 5000, thence. . . .

....on track 090° to ILEXY, then on transition. Maintain altitude assigned by ATC. Expect filed altitude 10 minutes after departure.

JAYJO TRANSITION (ILEXY4.JAYJO) ZENZI TRANSITION (ILEXY4.ZENZI)

AUSTIN, TEXAS AUSTIN EXEC (EDC)

21 MAR 2024

2

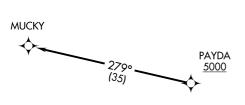
SC-3, 22 FEB 2024

AWOS-3 118.825 CLNC DEI

CLNC DEL (when twr closed) 126.025

EXECUTIVE TOWER \* 120.3 (CTAF)
UNICOM

122.975 AUSTIN DEP CON 127.225 317.65 TOP ALTITUDE: ASSIGNED BY ATC





## TAKEOFF MINIMUMS:

Rwys 16, 34: NA-Environmental. Rwys 13, 31: Standard.

NOTE: RADAR required.

NOTE: DME/DME/IRU or GPS required.

NOTE: RNAV 1.

NOTE: Chart not to scale.

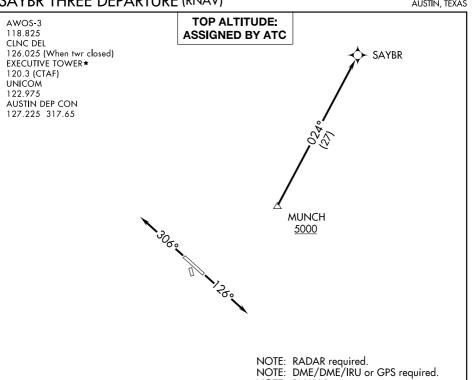
V

#### DEPARTURE ROUTE DESCRIPTION

<u>TAKEOFF RUNWAY 13:</u> Climb on heading 126° or as assigned by ATC for vectors to cross PAYDA at or above 5000, thence. . . . <u>TAKEOFF RUNWAY 31:</u> Climb on heading 306° or as assigned by ATC for vectors to cross PAYDA at or above 5000, thence. . . .

....on track 279° to MUCKY. Maintain altitude assigned by ATC. Expect filed altitude 10 minutes after departure.

# SAYBR THREE DEPARTURE (RNAV)



NOTE: RNAV 1.

NOTE: For DFW terminal area arrivals

at FL230 or below only.

#### TAKEOFF MINIMUMS

Rwys 16, 34: NA-Environmental.

Rwys 13, 31: Standard.

NOTE: Chart not to scale.

21 MAR 202

2

SC-3, 22 FEB 2024

### 7

#### DEPARTURE ROUTE DESCRIPTION

TAKEOFF RUNWAY 13: Climb on heading 126° or as assigned by ATC for vectors to cross MUNCH at or above 5000, thence. . . .

TAKEOFF RUNWAY 31: Climb on heading 306° or as assigned by ATC for vectors to cross MUNCH at or above 5000, thence. . . .

....on track 024° to SAYBR. Maintain altitude assigned by ATC. Expect filed altitude 10 minutes after departure.