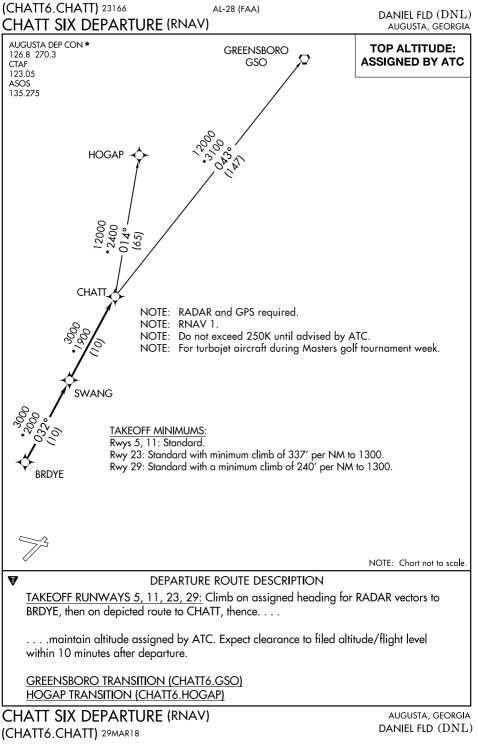


SE-4,

22 FEB 2024

đ

21 MAR 2024



SE-4,

22 FEB 2024

đ

21 MAR 2024

SE-4, 22 FEB 2024 to 21 MAR 2024

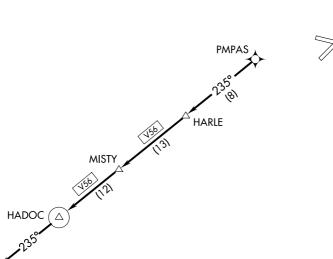
AUGUSTA DEP CON * 126.8 270.3 CTAF 123.05

SE-4,

22 FEB 2024

đ

21 MAR 2024



TAKEOFF MINIMUMS Rwys 5, 11: Standard.

Rwy 23: Standard with minimum climb of 337' per NM to 1300.

Rwy 29: Standard with minimum climb of 240' per NM to 1300.

- NOTE: RADAR and GPS required.
- NOTE: RNAV 1.

V

- NOTE: Do not exceed 250K until advised by ATC.
- NOTE: For turbojet aircraft only.
- NOTE: For use during Masters golf tournament week only.

NOTE: Chart not to scale.

DEPARTURE ROUTE DESCRIPTION

<u>TAKEOFF RUNWAYS 5, 11, 23, 29:</u> Climb on assigned heading for RADAR vectors to PMPAS. Then on depicted route to HADOC, then fly heading 235°, for RADAR vectors. Thence. . .

. . .maintain altitude assigned by ATC. Expect clearance to filed altitude/flight level within 10 minutes after departure.

TOP ALTITUDE:

ASSIGNED BY ATC

(NDINA5.NDINA) 21280

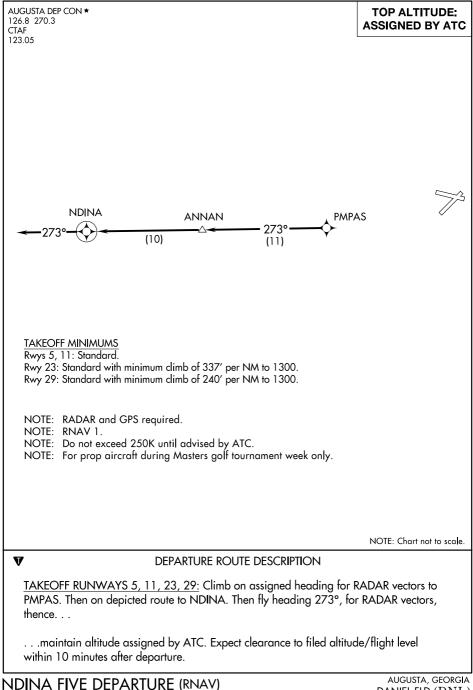
SE-4, 22 FEB 2024

đ

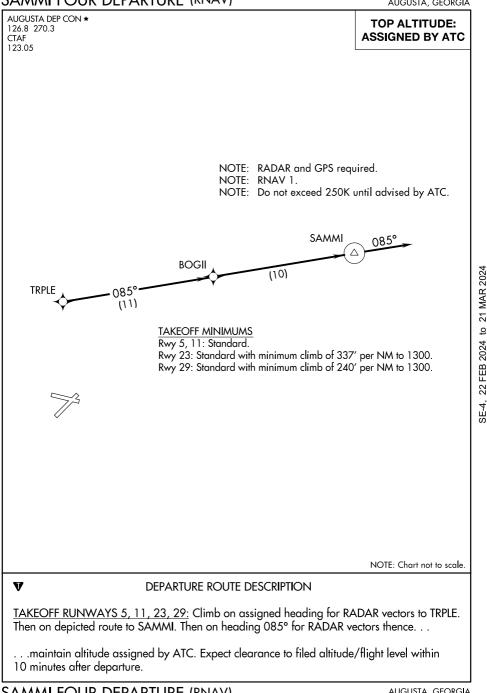
21 MAR 2024

AL-28 (FAA)

NDINA FIVE DEPARTURE (RNAV)



(SAMMI4.SAMMI) 21168 AL-28 (FAA) SAMMI FOUR DEPARTURE (RNAV)



SAMMI FOUR DEPARTURE (RNAV) (SAMMI4.SAMMI) 29MAR18